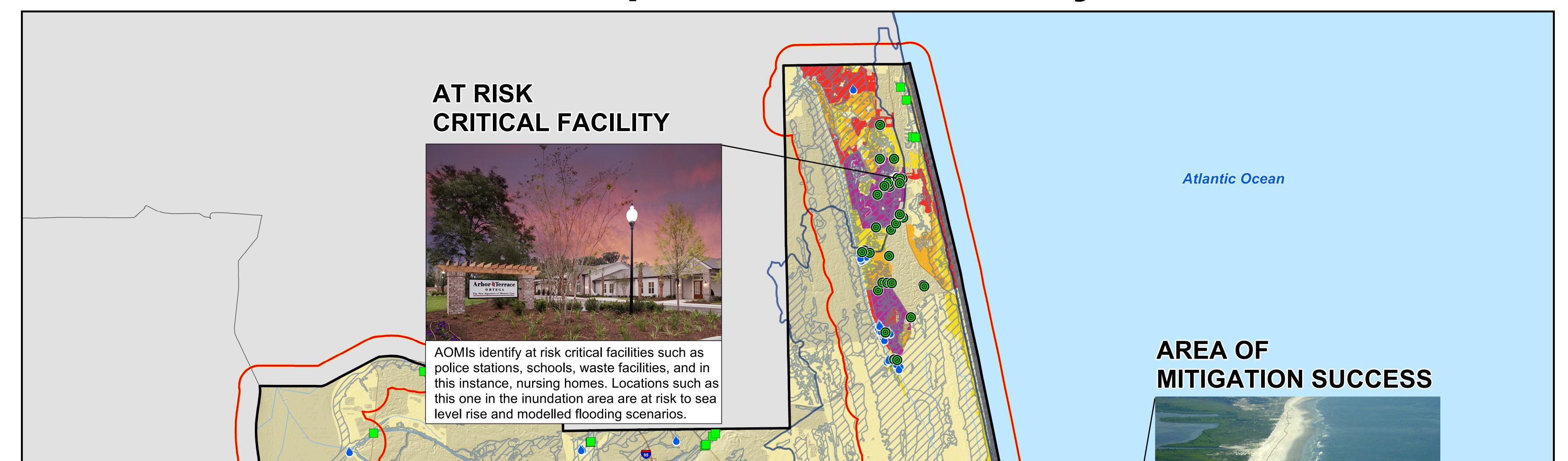
Flood Risk Map: St. Johns County, Florida



KEY EMERGENCY ROUTES OVERTOPPED

Overtopped roads could potentially be an issue throughout St. Johns County. There are a number of emergency routes that could become overtopped in the case of a flooding event.

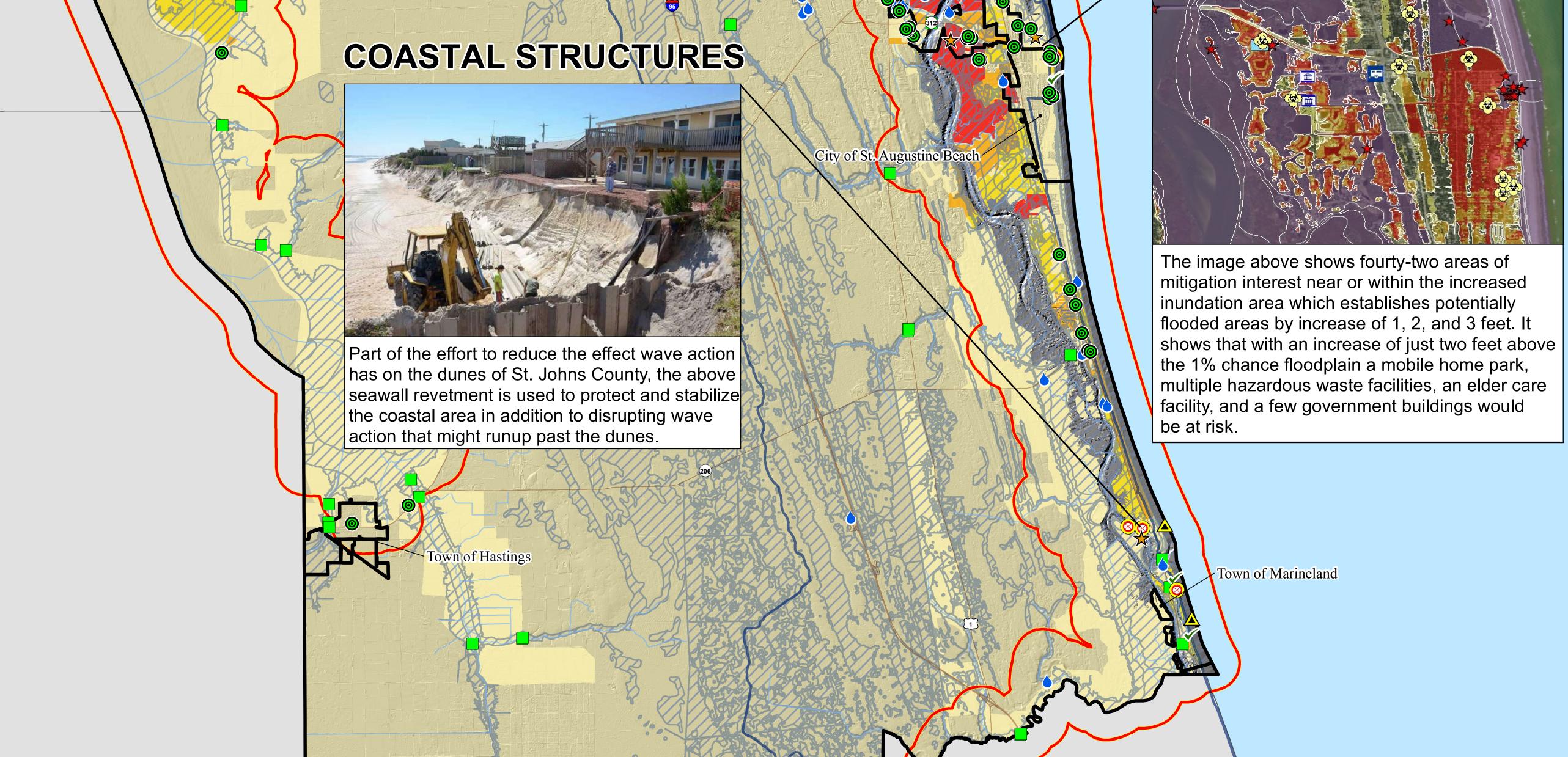
03080103

St. Johns County

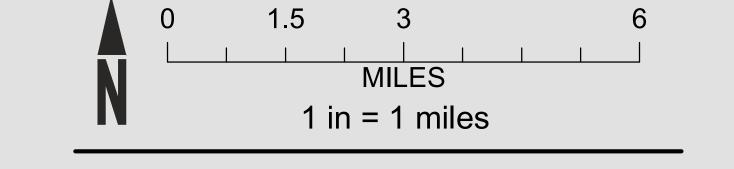


The Local Mitigation Strategy for St. Johns County lists initiatives that have been completed, planned, and cancelled. In 2002 and 2005, construction of a beach restoration project was done for over 6,000,000 cubic yards of sand dredged from the St. Augustine Inlet ebb shoal.

1, 2, AND 3 FOOT FLOOD **INUNDATION INCREASES**

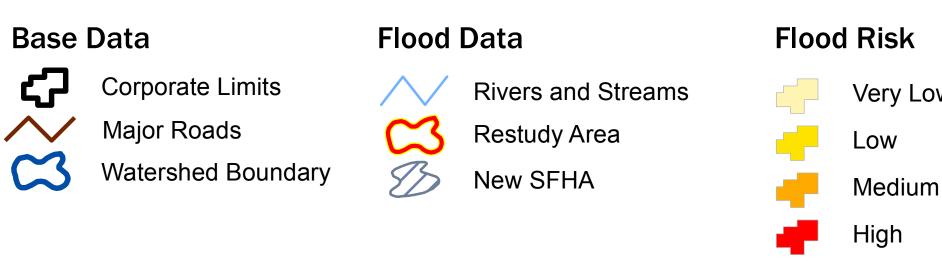


City of St. Augustine -

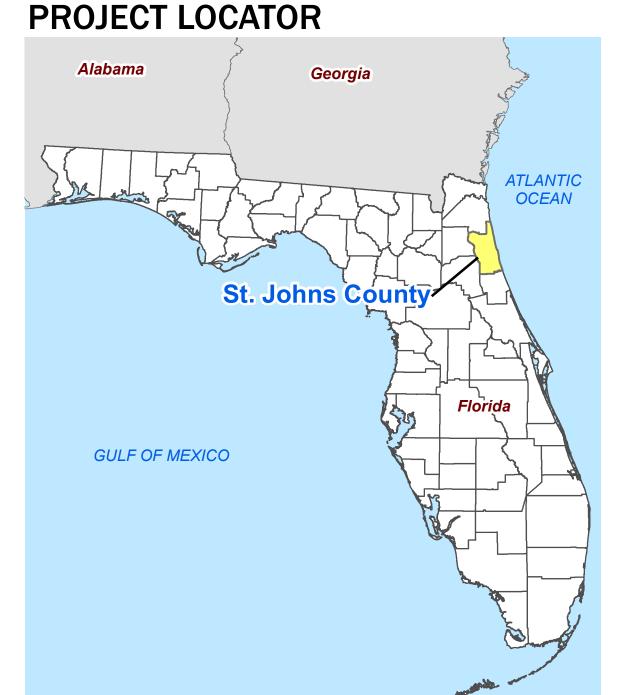




MAP SYMBOLOGY



	Flood Risk	Areas of Mitigation Interest
treams	Very Low	At-Risk Essential Facilities Past Claims Hot Spot
l	Low	Streamflow Constrictions Other Flood Risk Areas
	Medium	Ocastal Structures Areas of Significant Riverine or Coastal Erosion
	High	Key Emergency Routes
	Very High	 Overtopped During Frequent Flooding Events Cher



Risk Mapping, Assessment, and Planning (Risk MAP) FRM FLOOD RISK MAP St. Johns County, Florida FEMA

HUC-8 Code 03080103, 03080201

For more information of data used for this non-regulatory map, please consult the St. Johns County, Florida Flood Risk Database and Flood Risk Report.

